Advances in urban planning and territorial management in the city of Lorca after earthquake of May 11, 2011

S. García-Ayllón Veintimilla¹, Antonio Tomás Espín¹, Ródenas Quiñonero, J.L.¹

¹ Department of Civil Engineering, Technical University of Cartagena (UPCT), Spain.

Although the Lorca earthquake of May 11, 2011 had a moderate magnitude, it finally caused several casualties, being the first earthquake with deaths in Spain in the past 40 years, and important structural damages, forcing that about 10,000 people were unable to return to their houses.

The city of Lorca is located in an environment of certain seismic vulnerability due to the presence of the Alhama fault, so the possibility of another earthquake cannot be ruled out. Nevertheless, management of the process and the mechanisms for damage assessment in urban areas are a topic which to date has scarce tradition in Spanish engineering. Therefore, the actions to be undertaken in the urban regeneration must be based on integral tools, such as seismic microzonation, and must affect certain fields of knowledge, such as territorial management and urban planning.

This article presents new techniques for aftershock management and damage assessment, with the experience acquired in the 2011 earthquake, and analyzes the proposals that have been recently developed in the city of Lorca from the territorial point of view.

Keywords: earthquake management, urban microzonation, aftershock evaluation techniques, seismic territorial management

1 The Lorca earthquake of May 11, 2011

The Lorca earthquake of May 11, 2011 had a magnitude of 5.1 Mw, being preceded two hours earlier by a premonitory earthquake of 4.5 Mw. The earthquake was also felt in the neighbouring provinces of Almeria, Albacete, Granada, Alicante and even in Jaén, Málaga, Ciudad Real and parts of the city of Madrid (Fig. 1). Multiple aftershocks occurred in the hours following the shock of 18:47, with that of the largest magnitude of 3.9 Mw occurring at 22:37, causing finally 9 deaths and more than 300 injured.



Figure 1. Location of Lorca in (a) Spain and (b) Murcia.

The Murcia region where Lorca lies is one of the most active seismic zones of Spain. Nevertheless, the Lorca basic acceleration of 0.12g in the Spanish seismic code [1] is not among the most dangerous (Fig.2).

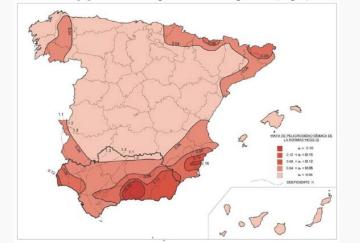


Figure 2. Map of seismic intensities in Spain [1].

The main quake occurred on land approximately 2 km northeast of the town of Lorca. Its hypocenter was very shallow, at a depth of about 1,000 metres. The area is located on the plate boundary between the Eurasian plate and the African plate. However, most of the earthquakes in the region do not often reach perceptible magnitudes, and are therefore not usually felt. It has been estimated that the earthquake was a direct result of a strike-slip fault close to another major fault, the Alhama of Murcia one. This fault is a very shallow line, which extends from 40 to 50 km, of which local specialists noted the presence of rupture surfaces in the vicinity [2].

2 Damage assessment and zoning.

The analysis of this earthquake was particularly interesting from the standpoint of damage. Many public buildings, housing and heritage were affected. Within the zonal distribution of damage, certain areas not particularly close to the epicentre were notable, such as the neighbourhoods of La Viña and San Fernando or the old town.

The severity of the shock was largely due to the combination of shallow depth (an earthquake at a depth of one kilometre is very rare in the area) and a moderate magnitude. In Lorca, near the epicentre, the seismic event was assigned with an EMS-98 macroseismic intensity of I = VII, while other nearby areas detected movements of V [2].

An estimated 80 % of homes were to some extent damaged, with over 1,300 having to be demolished in the following months. However, this distribution of damage was quite heterogeneous and upon analysis did not relate to only seismic parameters. In addition, it should be noted that despite the high number of homes affected, only one building actually collapsed during the earthquake (Fig. 3).

With regard to aftershock damage assessment, from the very moment of the earthquake, a large and heterogeneous group of volunteer technicians were responsible for the emergency evaluation of the housing in Lorca, a task in which the authors participated. The object of this evaluation corresponds to an initial baseline assessment of safety and habitability of buildings, so the data obtained are approximate. A total of 7,839 buildings were analyzed during the first week. These data have been incorporated by the town hall and the Department of Public Works and Planning to the municipal mapping database to make available georeferenced damage data for analysis from a territorial perspective.



Figure 3. (a) Church of Santiago. (b) Building collapsed in La Viña.

The buildings were classified with green, yellow and red labels. The green classification meant safety of use, although the building could have minor damage such as cracks, crevices or small landslides. The yellow rating indicated a damaged building with access available based on the elimination of risk (e.g. the demolition of damaged roofs or parapets). Use of these buildings could also be cautiously granted as long as they had no more than non-decisive structural damage to their overall stability, following a visual inspection. The red label marked a structurally damaged building, with access to the property being prohibited. In Figure 4, typical damages labelled at green, yellow and red labels, respectively, are showed.

Globally, the damage in a total of 5,155 buildings was analyzed in the metropolitan area of Lorca. Of these, 889 (13 % of the total) were initially classified to be yellow or red level. Damage is interesting in some census districts of La Viña neighbourhood, such as the 1013th and 1024th districts, with percentages of damaged buildings of 41 % and 40 % of the total number of buildings of each district. Others, such as the 1004th census district, which is representative of the historic city centre, suffered damage classified in yellow or red in 16 % of its buildings [2].

At this sense, a field study to document the seismic behavior in reinforced concrete buildings damaged in Lorca earthquake, 2011 has been implemented by Department of Civil Engineering of Universidad Politécnica de Cartagena. After a comparison and validation process, from an initial sample of 1,050 buildings have been selected a total of 406 homogeneous cases, removing unusual data or those where insufficient information was available. For every building, the observed damage grade μD in EMS-98 scale [3] has been reported.



Figure 4. Damages in structural and non-structural elements of buildings after the Lorca earthquake, 2011 typically labelled as a) green label, b) yellow lebel or c) red label. Source: Authors.

Table 1 shows the age distribution of the analyzed buildings as a function of the constructive periods, defined by considering the Spanish structural and seismic codes. Figure 5 shows the observed damage grade depending on its period of construction. For example, within the group of structures constructed prior to 1963, 42.2 % presented high damage levels (μ D=3) whereas this percentage diminished to 6.6 % in the buildings constructed after 1996. On the contrary, only 6.7 % of the buildings belonging to the first group presented a slight grade of damage (μ D=1), with this value reaching 39.6 % in the more recently constructed buildings.

Table 1. Distribution of building typologies analyzed in the Lorca earthquake and its periods of construction according to the Spanish seismic code level.

Period of construction	Spanish seismic code	Code level	Number of buildings	% Buildings
I. Before 1963	-	Pre-code	45	11.1%
II. 1963-1974	Recommendation MV-101 (1962)	Pre-code	85	20.9%
III. 1975-1995	PGS-1 (1968) and PDS-1 (1974)	Low code	170	41.9%
IV. 1996 until now	NCSE-1994 and NCSE-2002	Medium code	106	26.1%

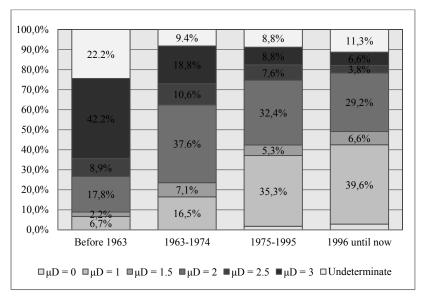


Figure 5. Distribution of EMS-98 mean damage grade observed on RC buildings after the Lorca earthquake, according to its period of construction.

Nevertheless, as compared to the damage in buildings, the infrastructures were barely affected. The viaducts and tunnels of the A-7 road and the urban bridges of the city withstood the earthquake well and only minor damage was reported. In the railway infrastructures, Lorca Sutullena station was the most affected and was demolished, while the Lorca-Águilas line (which itself was rendered unusable by flood damage months later) was barely damaged. Similarly, in water infrastructures such as the dams of Valdeinfierno and Puentes there were no problems, with the only damage being registered in the urban drainage networks.

In this way, from the first moment of the evaluation, it could be seen that the distribution of damage was very varied which meant that its explanation required territorial analysis of the urban environment. The asymmetric distribution of parameters such as the urban plot or the soil nature generated an unexpected distribution on many occasions, if a purely traditional seismological analysis was followed.

The town of Lorca, which currently has more than 91,000 inhabitants, sits on a narrowing of the River Guadalentin. It is an area where the river leaves the Cuenca Alta through a pass in the Sierra de la Tercia and which has been used as a place to ford the river since ancient times, which has made it a privileged communication centre for centuries. The activity of the Alhama de Murcia fault has always allowed territorial conditions ideal for urban development, because of the high escarpment that provided the primitive inhabitants of the city with excellent visibility and security. This primitive urban planning has not been without problems. The 1674 earthquake caused extensive damage to the city but marked the beginning of an ambitious program of urban reconstruction, generating a very special baroque district that remains to this day, protected under the planning of a special protection plan [4].

This historic urban district consists mostly of buildings of masonry wall structures with internal elements with a low seismic adaptive capacity. Its construction types are considered highly vulnerable due to their high mass and their low embedment between the wall planes.

Another of the most influential factors in the earthquake registered on a site is called the local effect, which consists in the amplification or attenuation of the ground motion as a function of the geological structure and topography of the urban environment. With this regard, design codes used to define with an amplification parameter, depending on the characteristics of the ground, which makes possible to distinguish four soil types according with a parameter *C* in NCSE-02, or five types of soil according with a parameter *S* in Eurocode-8 [5].

A simple interpolation of this parameter, based on the high number of existing geotechnical studies in the town of Lorca (Fig. 6) allows us to elaborate a zonification that explains certain results of the earthquake.



Figure 6. Inventory of soil amplification factors C in Lorca, according to NCSE-02 classification.

In this sense, the Department of Public Works and Planning of the Region of Murcia has commissioned a microzonation study of Lorca to the Technical University of Cartagena [6], being recently developed. From these data, a map overlay of soil characteristics versus vulnerability index or damage grade can be implemented (Fig. 7).

An analysis of the incidence of damage out of the total number of buildings for each soil type shows a clear increase in damage to the soil type C (or type III in NCSE-02), referring to Guadalentín river sedimentary deposits. This explains cases such as that of the neighbourhood of San Fernando, where the 232 homes from the nine buildings in the neighbourhood had to be completely demolished because of the serious damage.

3 New evaluation techniques for information and aftershock management.

An important aspect to consider after an earthquake is that damage evaluation provides homogeneous information of the affected area. There are, however, usually distorting variables (capacity of the evaluators, subjectivity, information management, etc.) as we can see from acquired experience (Table 2).

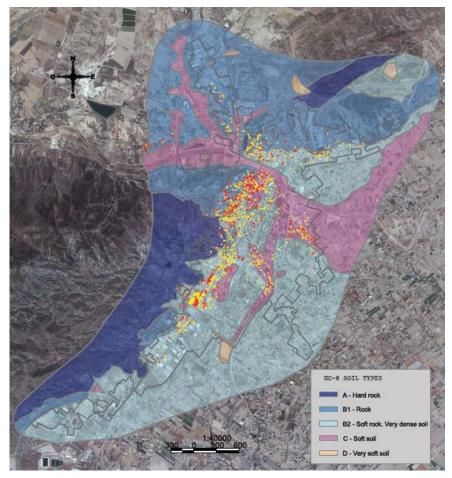


Figure 7. Overlapping of damage in buildings classified with yellow and red labels over soil types identified in microzonation study of Lorca, according to EC-8 classification.

In the case of the Lorca earthquake no lives were lost due to the structural collapse of a building or infrastructure. Most of the material damage was associated with wrong urban configurations or little care in the construction details, with the most common structural pathologies being phenomena such as soft plant, short pillars or poor design in reinforced concrete.

Based on the experience gained in this earthquake, a quick after-shock assessment form to ensure safety has been proposed by a workgroup formed by the Department of the Presidency of the Region of Murcia, the UPCT and others organisms and public institutions [7].

Table 2. Damaged	building	classification	categories.

	Turkey (1999)	Colombia (2009)	Chile (2010)
GREEN (safe, usable or habitable) YELLOW (caution, restricted entry or temporary disablement,	Little or no structural damage. Temporary occupation allowed. Damage to structural and / or non-structural elements. Temporary occupation not	Low risk for global stability, geotechnical problems, structural damage and / or non- structural damage. Low risk, after measurements, global stability, geotechnical problems, structural damage and / or non-	No damage or very limited on the whole. No restrictions on use. Damage, structural or non-structural sufficient for controlled risk to people. Partial closure
dubious safety)	allowed, except for emergencies.	structural damage.	and limited entry.
ORANGE (unhabitable)	Not specified.	High risk for global stability, geotechnical problems, structural damage or non-structural damage.	Not specified.
RED (risk, unsafe or disablement)	Significant risk of collapse with aftershocks. Entry not allowed. Measures to prevent sudden collapse.	High risk for at least two (or very high for at least one) of the following reasons: global stability, geotechnical problems, structural damage, non- structural damage.	Elevated damage involving high risk of injury to persons. The building should be closed.



(a) (b) (c) Figure 8. Building in danger of collapse. Evidence of crashes in (a) joint between buildings and (b) corner pillar. (c) Collapse.

For example, the building located in the Aprendices Square had an unexpected collapse during its demolition due to the damage on the ground floor and first floor (Fig. 8). It had, according to its evaluator, only serious damage in facades and the fall of part of the breastplate housing, causing the financial ruin of the building. According to the proposed form, this building would be directly classified as a potential collapse (red label) since it presented foundation settlements and noticeably leaning.

Región 22 de Murcia	ESTRUCTURAS PORTICADAS	RECOMENDACIONES Y MEDIDAS DE SEGURIDAD
EVALUACIÓN RAPIDA DE DAÑOS EX	PEDIENTE Nº	Evacuar edificación vecina laquienta Derecha Frontal Trasera
IDENTIFICACIÓN DE LA EDIFICACIÓN Dirección: Catle Nombre de la vás: Nombre de defísio: Nº Plantas sobre resarte Uso Residencial Sahuf De	portivo Comercial Otros indicar	Regare regular enduato (indica) Accese parate a sonal (indica) Protobal a casese Vivencia devasigadas Vivencia devasigadas Aportalizational Con el edentro En el ed
	Subtrie Educación merciar Garaje Parcial Oficina Si Internet Toda el edificio A parte del piso n ^a	
Curation for a data distribution estimation in tests of a capacity de concerna accession, functions on reago on transmission of the second accession of tests of the data second accession, function of the data second accession, function of the data second accession of the period accession of the monitory of the second accession of the data second accession	minente, etc. minente, etc. mola personal de los usuarios en cuanto a calda 2 o 3 con un agrietamiento leve (ancho entre 1-3 maise de elementos de albalitería con riesgo consis de riesgo especial.	Demokicika de elementes con peligre de calda/ventos: Extentores Henrores
entrophysical and a second set with the second set with the second set of the second sec	2 ó 3 con un agristamiento leve (ancho entre 5-2 agristamiento Auste (ancho - 2 mm) y baras dista zonas con raigo de cótajos oliminente, o general de la edificación con distanda de minente: demolición de partes de edificación das etc., previo <u>zitome técnico municipal y</u>	Otes meldas a adoptar (pcondonar, contar calles)Croquis/Blauccin/Otros: indoar:
		Perig de existanción Dia Mes Alto Ison Peres

(a) (b) Figure 9. Completion of the proposed form. (a) Front. (b) Back [7].

4 The territorial management perspective in the analysis of the seismic vulnerability of urban areas.

After the 2011 earthquake the Region of Murcia has launched certain planning measures in order to eliminate seismic vulnerabilities of its territory. In order to be prepared against a possible new earthquake, the SISMIMUR plan has been recently update [8] by the General Directorate of Civil Protection of the Region of Murcia. This document specifies the seismic hazard, estimates vulnerability and the seismic risk in terms of damage and produces a catalogue of risk factors for buildings of particular importance that are located in areas where the intensity can be equal to or greater than VII for return periods of 475 years and 975 years in the Region of Murcia.

In the same direction, another interesting measure to qualify the level of the available staff for the building design has been to start developing seismic strategy guides from the Ministry of Works and Planning of Murcia. These technical documents establish clear rules of seismic design for the reconstruction of buildings and provide rapid aftershock assessment protocols with standardized forms [9]. At a local level, a strategic action to prepare the city of Lorca for a possible new earthquake lies in adequate planning. Lorca is a city under reconstruction and in continuous urban growth (Fig. 10).

In this sense, the above-mentioned microzoning of Lorca is very interesting, being implemented from a holistic and multidisciplinary perspective that is able to combine fields of knowledge such as seismic, geological, geotechnical or structural engineering. This is a standard procedure in cities with a seismic tradition such as Tokyo, Bogota or Santiago de Chile, but is a pioneering project for this size in Spain. It will also cover innovative areas such as territorial planning and land use, after detecting in the 2011 earthquake phenomena associated with topography, urban growth in undue environments risk or the urban configuration of buildings in an earthquake.

After the earthquake of May 11, there were some voices that postulated the possibility of modifying the existing seismic code (NCSE-02 for buildings) due to the acceleration of 0.369g achieved in an environment where the norm envisages just 0.12g, with the possibility of extending this to 0.196g under certain assumptions. The presence, however, of most damage associated with inadequate designs without any seismic quality and the lack of regard for any of the recommendations of the standard itself in effect denies the need.

The problem therefore lies rather in the need to adapt the local factor of each environment rather than to conduct an overall review and update of the state regulations after the occurrence of specific events. In many cases, the local effect is dominant on the effects of the source and wave propagation, and thus, its inclusion in the estimation of the expected ground motion is of prime importance.

Quantifying the local effect is very complex because it involves many aspects. In studies at regional scale such as SISMIMUR, more or less simple geological classifications tend to be employed, encompassing different soil types in the region of study. For each class an average amplification factor is adopted, which is applied to the estimated motion in hard rock or soil, thus the resulting movement includes the local effect [8].

In this field, it is important to consider the necessary adaptation of many buildings now to be rebuilt with CTE update legislation [10]. This will alter the original configuration of almost all these buildings. That presents a unique opportunity to review the entire General Plan, the principal technical tool in the Spanish legal system at municipal level. A new more technological general plan with urban growth and development, taking into account the territorial results of microzoning performed would reduce as far as possible the seismic vulnerabilities of the city with the proven risk of Lorca and it would be a very useful and innovative tool.

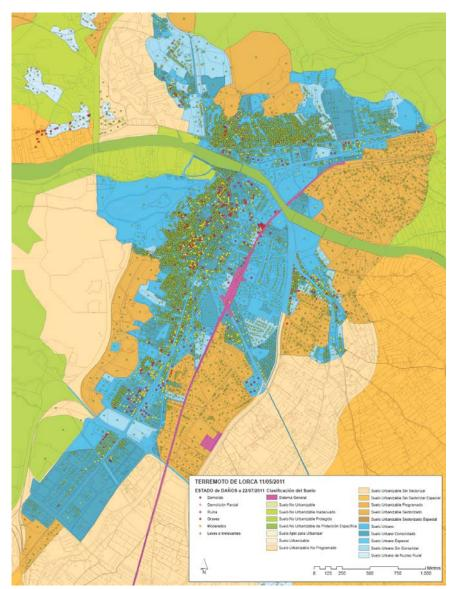


Figure 10. Distribution of damage in urban planning schedule.

5 Conclusions and future performances

The experience provided by the Lorca earthquake of May 11, 2011 brings us the following conclusions:

1) The implementation of a planning and seismic strategy with fast action protocols is necessary. These protocols should incorporate damage assessment forms, which are rigorous yet simple and adaptable to a massive intervention by technicians and volunteers.

2) It is very important to integrate the local seismic factor. It is not necessary to cause general changes in seismic regulations based on specific events, but to update tools that empower at regional and local level to prevent seismic vulnerabilities in the various municipalities.

3) In spite of the technical advances in seismic structural design, many urban areas still present a major level of seismic risk due to the high vulnerability of their buildings, mainly certain constructions designed without seismic regulations or with out-of-date codes. Therefore, the period of construction is another of the main factors to be considered in order to plan the development of the urban plot and management new emergency situations.

4) At this sense, the large number of buildings that will require having their configuration modified during the rebuilding because of the need to adapt to current building regulations recommends a complete overhaul of the General Municipal Plan in Lorca. Technifying urban planning, adapting building typologies to particular seismic problems based on tools such as microzoning or SISMIMUR in cities with high risk of major seismic events or vulnerabilities like Lorca, is recommended as a future policy.

6 References

- [1] Ministry of Development of Spain, *National construction seismic code* (*NCSE-02*): Madrid, Spain, 2002
- [2] Geographical National Institute of Spain, *Informe del sismo de Lorca del 11 de mayo de 2011*: Madrid, Spain, 2011.
- [3] Grünthal, G (ed.), *European Macroseismic Scale 98 (EMS-98)*. Conceil de L'Europe, Cahiers du Centre Européen de Géodynamique et de Séismologie: Luxembourg, 1998.
- [4] Council of Lorca, General Urban Plan of Lorca: Lorca, Spain, 2007.
- [5] Comité Européen de Normalisation, *Eurocode-8: Design of structures for earthquake resistance (EC-8)*: Bruselas, Belgium, 2004.

- [6] Department of Public Works and Planning of the Region of Murcia, *Estudio de microzonificación sísmica en el municipio de Lorca*, Universidad Politécnica de Cartagena: Cartagena, Spain, 2014.
- [7] General Directorate of Civil Protection, *Evaluación rápida de daños en emergencias. Protocolos de activación y actuación del grupo de evaluación de daños.* Frías, A. & Guzmán, J.A. (eds.), Department of the Presidency of the Region of Murcia: Murcia, Spain, 2015.
- [8] General Directorate of Civil Protection, Plan Especial de Protección Civil ante el riesgo sísmico en la Región of Murcia (SISMIMUR II). Department of the Presidency of the Region of Murcia: Murcia, Spain, 2015.
- [9] Department of Public Works and Planning of the Region of Murcia, *Guidelines for the definition of an antiseismic strategy*. FHECOR Knowledge: Murcia, Spain, 2012.
- [10] Ministry of Housing of Spain, *Technical construction design code* (*CTE*): Madrid, Spain, 2010.